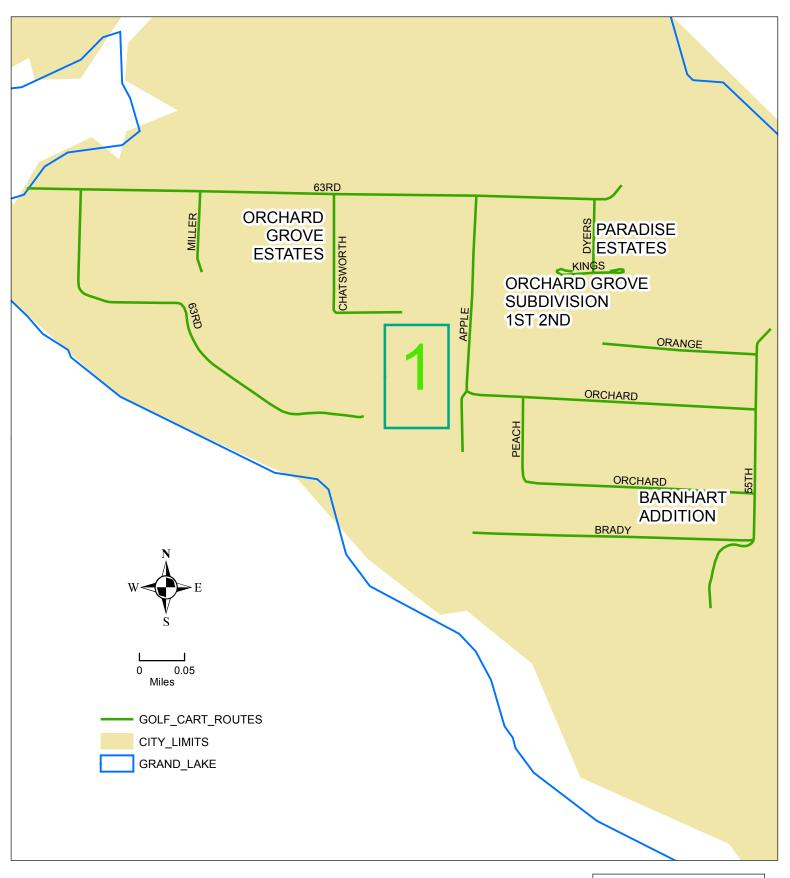


I DO HEREBY DECLARE THAT THIS MAP IS TRUE AND ACCURATE TO THE BEST OF MY KNOWLEDGE AS OF FEBRUARY 1, 2012 CODY BROWN GROVE 911 COORDINATOR



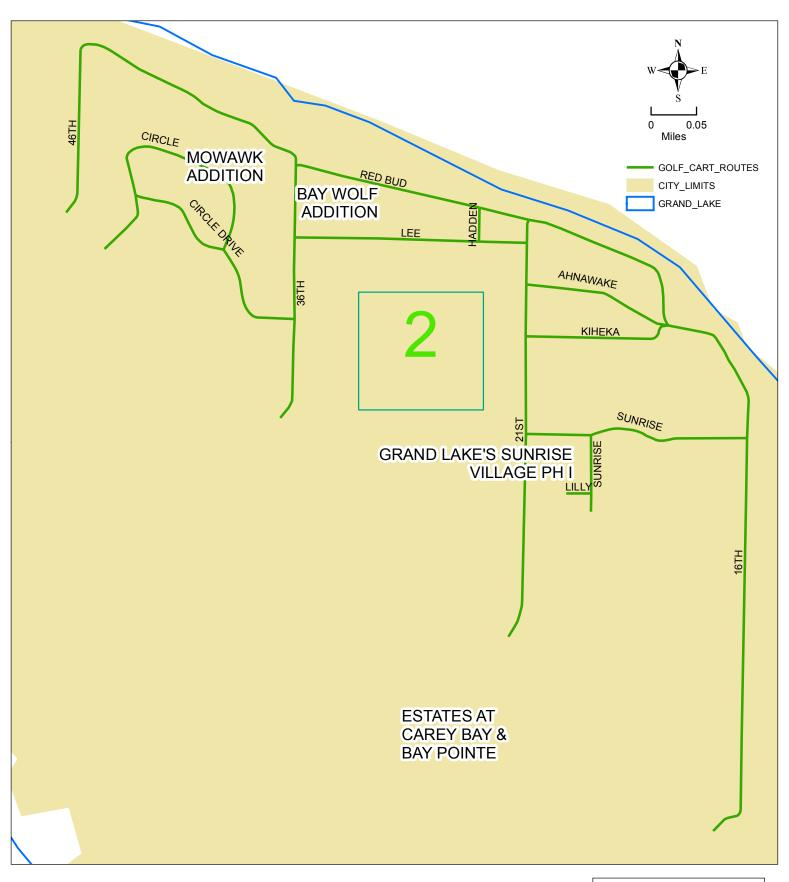
ORCHARD GROVE ESTATES AREA



I DO HEREBY DECLARE THAT THIS MAP IS TRUE AND ACCURATE TO THE BEST OF MY KNOWLEDGE AS OF FEBRUARY 1, 2012 CODY BROWN GROVE 911 COORDINATOR



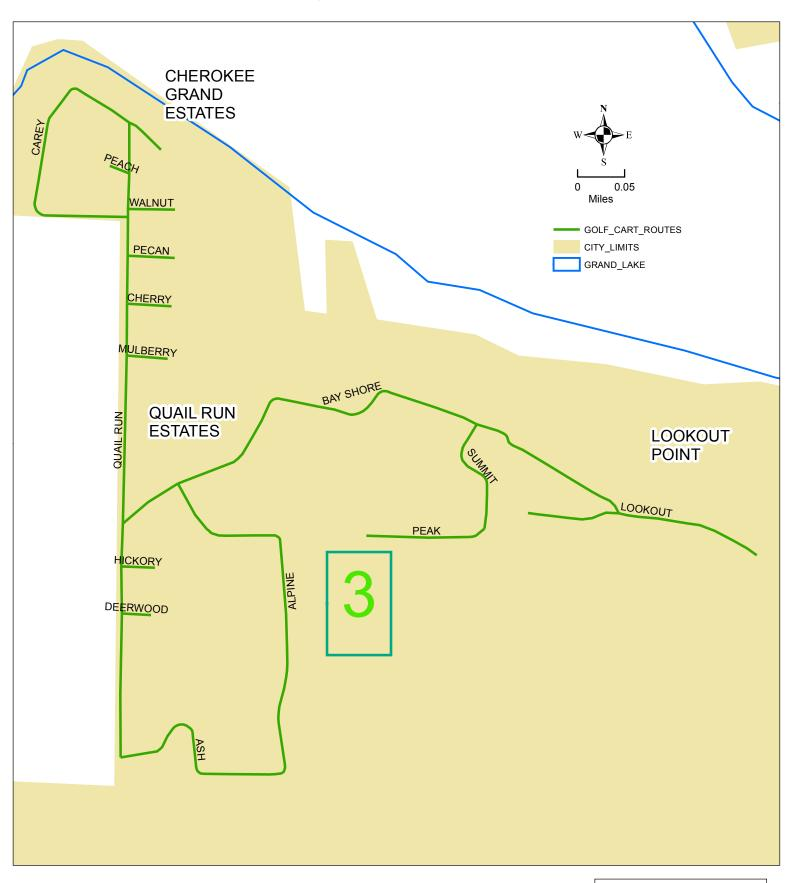
MOHAWK / BAYWOLF / SUNRISE AREA



I DO HEREBY DECLARE THAT THIS MAP IS TRUE AND ACCURATE TO THE BEST OF MY KNOWLEDGE AS OF FEBRUARY 1, 2012 CODY BROWN GROVE 911 COORDINATOR



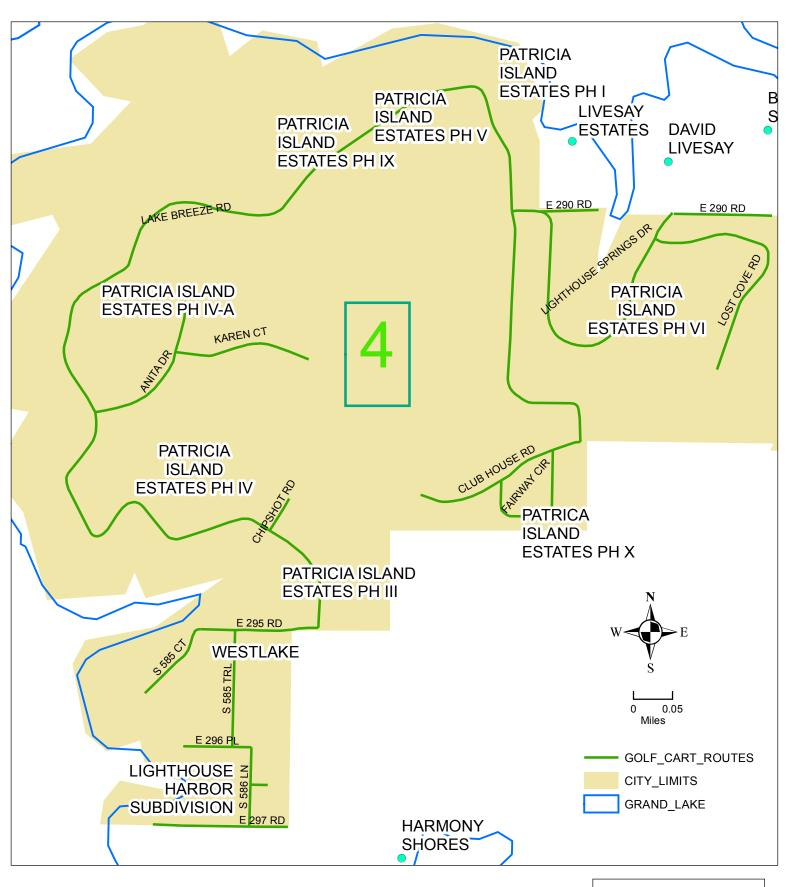
CHEROKEE / QUAIL RUN / LOOKOUT AREA



I DO HEREBY DECLARE THAT THIS MAP IS TRUE AND ACCURATE TO THE BEST OF MY KNOWLEDGE AS OF FEBRUARY 1, 2012 CODY BROWN GROVE 911 COORDINATOR



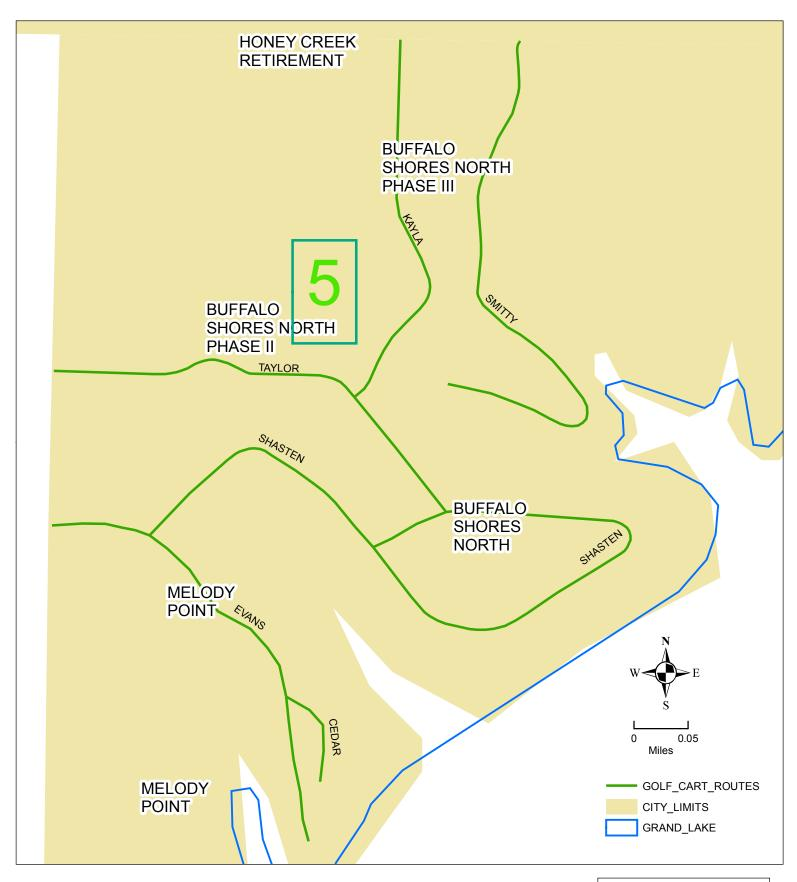
PATRICIA ISLAND ESTATES AREA



I DO HEREBY DECLARE THAT THIS MAP IS TRUE AND ACCURATE TO THE BEST OF MY KNOWLEDGE AS OF FEBRUARY 1, 2012 CODY BROWN GROVE 911 COORDINATOR



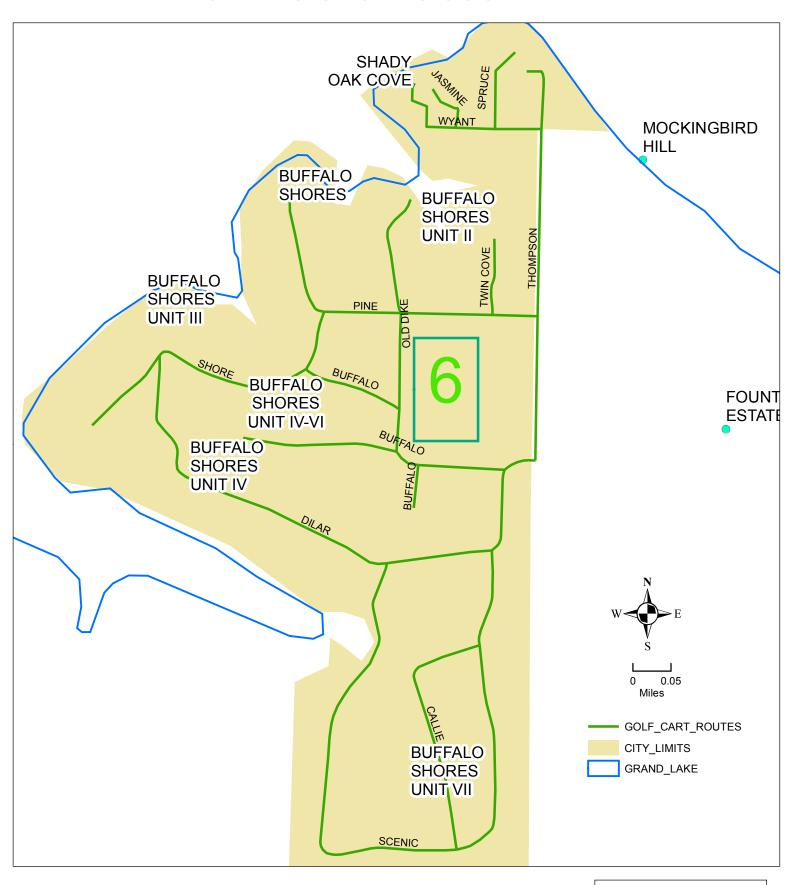
BUFFALO SHORES NORTH AREA



I DO HEREBY DECLARE THAT THIS MAP IS TRUE AND ACCURATE TO THE BEST OF MY KNOWLEDGE AS OF FEBRUARY 1, 2012 CODY BROWN GROVE 911 COORDINATOR



BUFFALO SHORES SOUTH AREA



I DO HEREBY DECLARE THAT THIS MAP IS TRUE AND ACCURATE TO THE BEST OF MY KNOWLEDGE AS OF FEBRUARY 1, 2012 CODY BROWN GROVE 911 COORDINATOR

